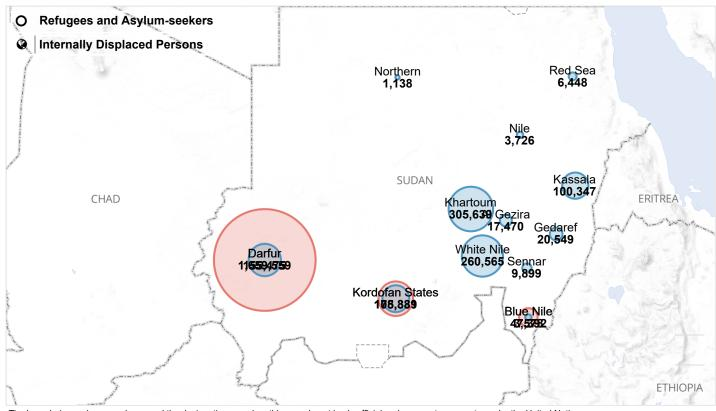
# **OPERATIONAL DATA PORTAL**

FORCIBLY DISPLACED, RETURNEES AND STATELESS PEOPLE



The boundaries and names shown and the designations used on this map do not imply official endorsement or acceptance by the United Nations

# **Refugees and Asylum-seekers**

**990,223** Last updated 30 Sep 2020

Source - UNHCR, COR, IPP

# **Internally Displaced Persons**

1,885,782

Last updated 31 Mar 2020

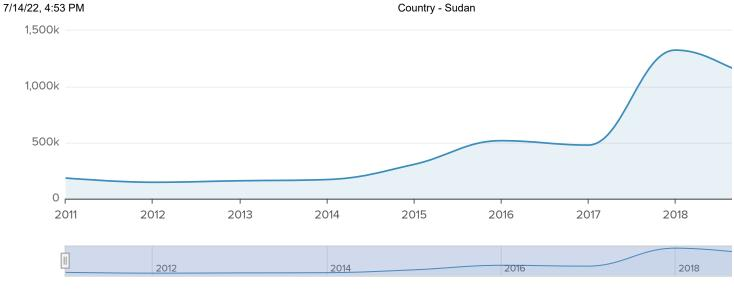
# **Refugee Returnees**

**2,060** Last updated 31 Dec 2019

Refugees and Asylum-seekers by Year

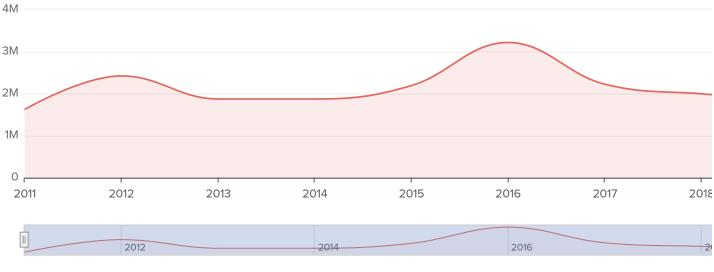
Source - Humanitarian Needs Overview

Source - UNHCR, COR



Source - UNHCR

Internally Displaced Persons by Year



Source - IOM, Government, OCHA

# Internally Displaced Persons by State

Location name	Source	Data date	Populatio	Population		
South Darfur	Humanitarian Needs Overview	31 Mar 2020	28.7%	541,213		
North Darfur	Humanitarian Needs Overview	31 Mar 2020	23.7%	446,441		
Central Darfur	Humanitarian Needs Overview	31 Mar 2020	21.3%	401,191		
West Darfur	Humanitarian Needs Overview	31 Mar 2020	9.9%	185,855		
South Kordofan	Humanitarian Needs Overview	31 Mar 2020	9.0%	170,531		
East Darfur	Humanitarian Needs Overview	31 Mar 2020	4.5%	84,859		
Blue Nile	Humanitarian Needs Overview	31 Mar 2020	2.5%	47,392		
West Kordofan	Humanitarian Needs Overview	31 Mar 2020	0.4%	8,300		

### All Refugees and Asylum-seekers by State

Location name	Source	Data date	Population	
Khartoum	UNHCR, COR, IPP	30 Sep 2020	30.9%	305,764
White Nile	UNHCR, COR, IPP	30 Sep 2020	26.3%	260,565
Kassala	UNHCR, COR, IPP	30 Sep 2020	10.1%	100,347
East Darfur	UNHCR, COR, IPP	30 Sep 2020	7.0%	69,745
West Kordofan	UNHCR, COR, IPP	30 Sep 2020	6.2%	61,175
South Darfur	UNHCR, COR, IPP	30 Sep 2020	5.1%	50,742
South Kordofan	UNHCR, COR, IPP	30 Sep 2020	3.8%	37,745
North Darfur	UNHCR, COR, IPP	30 Sep 2020	2.5%	24,477
Gedaref	UNHCR, COR, IPP	30 Sep 2020	2.1%	20,549
Al Gezira	UNHCR, COR, IPP	30 Sep 2020	1.8%	17,470
Central Darfur	UNHCR, COR, IPP	30 Sep 2020	1.0%	10,085
Sennar	UNHCR, COR, IPP	30 Sep 2020	1.0%	9,899
North Kordofan	UNHCR, COR, IPP	30 Sep 2020	0.7%	6,469
Red Sea	UNHCR, COR, IPP	30 Sep 2020	0.7%	6,448
Nile	UNHCR, COR, IPP	30 Sep 2020	0.4%	3,726
Blue Nile	UNHCR, COR, IPP	30 Sep 2020	0.4%	3,578
Northern	UNHCR, COR, IPP	30 Sep 2020	0.1%	1,138
West Darfur	UNHCR, COR, IPP	30 Sep 2020	0.0%	426

# Situations related to this Country

### Yemen Regional Refugee and Migrant Response Plan

#### Sudan - South Sudan

As the protracted emergency enters its sixth year, the South Sudan situation remains the largest refugee situation on the African continent. There are over 2.2 million refugees in Sudan, Uganda, Ethiopia, Kenya and the Democratic Republic of the Congo and a further 1.8 million people displaced internally in South Sudan. The situation continues to be characterized as a children's crisis with children constituting over 65 percent of the refugee population.

#### Sudan - Central African Republic Regional Response

The dire crisis in the Central African Republic continues to trigger massive forced displacement, increasing pressure on resources and living conditions in host communities and countries. Intense militia activity and inter-community violence hampers humanitarian access and exposes civilians to serious protection risks. According to OCHA, CAR remains the country with the highest humanitarian needs per capita, with 50 per cent of the population having to rely on humanitarian assistance to survive, while 25 per cent is displaced either internally or in a neighbouring country.

#### Sudan - Eradication of Statelessness in the East and Horn of Africa, and the Great Lakes Region

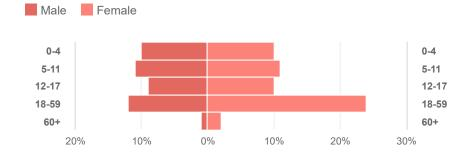
Highlighting statelessness in the 12 Member States of the ICGLR, and what is being done to eradicate it. Media coverage, testimonies of stateless persons, reports on the issue and all documents pertaining to the Brazzaville Declaration process can be consulted in English, French, Portuguese and Arabic.

#### Sudan - Regional Bureau for the East and Horn of Africa, and the Great Lakes Region

In September 2019, with the aim of bringing decision making closer to the point of delivery, UNHCR opened its Regional Bureau for the East, Horn of Africa and Great Lakes Region (EHAGL). It is located in Nairobi, Kenya and covers 11 operations: Burundi, Djibouti, Eritrea, Ethiopia, Kenya, Rwanda, Somalia, South Sudan, Sudan, Tanzania and Uganda. Within the EHAGL region, two situations are

#### Country - Sudan

managed by the Bureau: the South Sudan Regional Refugee Situation and the Burundi Regional Refugee Situation. The Bureau has accountability for strategic decision-making, regional prioritization, oversight of integrity issues, and quality assurance, and possesses the technical capacity to support country operations in a wide range of sectors such as education, child protection, economic inclusion and durable solutions.



# Refugees and Asylum-seekers by Age and Gender

Source - Humanitarian Needs Overview

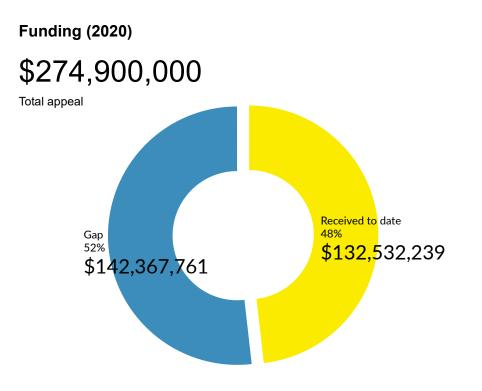
# Internally Displaced Persons by Age and Gender

Country of origin	Source	Data date	Population
South Sudan	UNHCR, COR, IPP	30 Sep 2020	729,530
Eritrea	UNHCR, COR, IPP	30 Sep 2020	121,337
Syrian Arab Rep.	UNHCR, COR, IPP	30 Sep 2020	93,497
Central African Rep.	UNHCR, COR, IPP	30 Sep 2020	25,940
Ethiopia	UNHCR, COR, IPP	30 Sep 2020	13,112
Chad	UNHCR, COR, IPP	30 Sep 2020	3,505
Yemen	UNHCR, COR, IPP	30 Sep 2020	1,892
Various	UNHCR, COR, IPP	30 Sep 2020	1,410

# Refugees and Asylum-seekers per Country of Origin

Country of origin	Source	Data date	Population
South Sudan	UNHCR, COR, IPP	30 Sep 2020	729,530
Eritrea	UNHCR, COR, IPP	30 Sep 2020	121,337
Syrian Arab Rep.	UNHCR, COR, IPP	30 Sep 2020	93,497
Central African Rep.	UNHCR, COR, IPP	30 Sep 2020	25,940
Ethiopia	UNHCR, COR, IPP	30 Sep 2020	13,112
Chad	UNHCR, COR, IPP	30 Sep 2020	3,505
Yemen	UNHCR, COR, IPP	30 Sep 2020	1,892

	Country - Sudan		
Country of origin	Source	Data date	Population
Various	UNHCR, COR, IPP	30 Sep 2020	1,410



Date of Funding Data

8 October 2020 (1 year ago)